

AGENDA SUPPLEMENT (1)

Meeting: Eastern Area Planning Committee

Place: Wessex Room, Corn Exchange, Market Place, Devizes SN10

1HS

Date: Thursday 1 November 2018

Time: 3.00 pm

The Agenda for the above meeting was published on 24 October 2018. Additional documents are now available and are attached to this Agenda Supplement.

Please direct any enquiries on this Agenda to Tara Shannon, of Democratic Services, County Hall, Bythesea Road, Trowbridge, direct line 01225 718352 or email tara.shannon@wiltshire.gov.uk

Press enquiries to Communications on direct lines (01225)713114/713115.

This Agenda and all the documents referred to within it are available on the Council's website at www.wiltshire.gov.uk

7 Planning Applications and Items (Pages 3 - 42)

DATE OF PUBLICATION: 6 November 2018



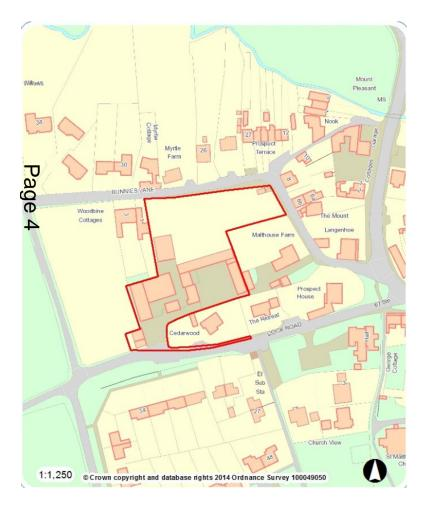


Eastern Area Planning Committee

1st November 2018

7a) 17/08775/FUL Malthouse Farm, 1 Bunnies Lane, Rowde, SN10 2QB Hybrid Planning Application seeking: Part: Outline application for residential development of 3 market sector dwellings including siting, access and parking; and Part: Full Permission for the change of use of the retained buildings to form 3 market sector dwellings including external appearance and parking.

Recommendation: Approve with Conditions

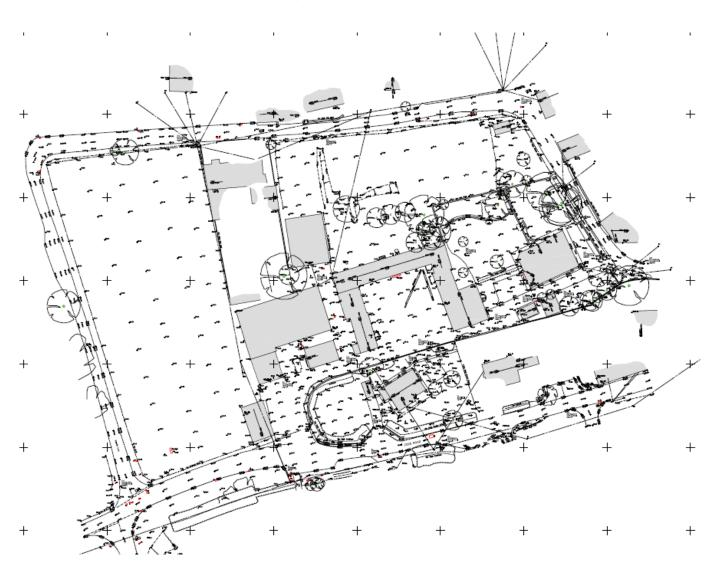




Site Location Plan

Aerial Photography

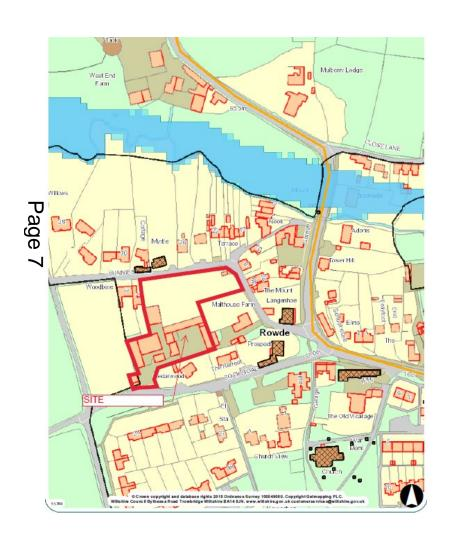
Existing site layout



Proposed Layout



Site location plan identifying nearby constraints



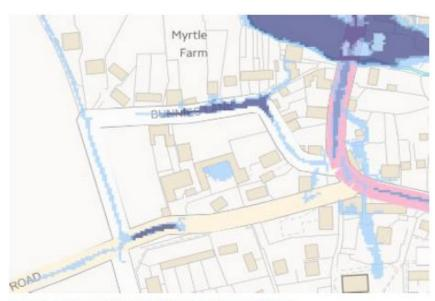
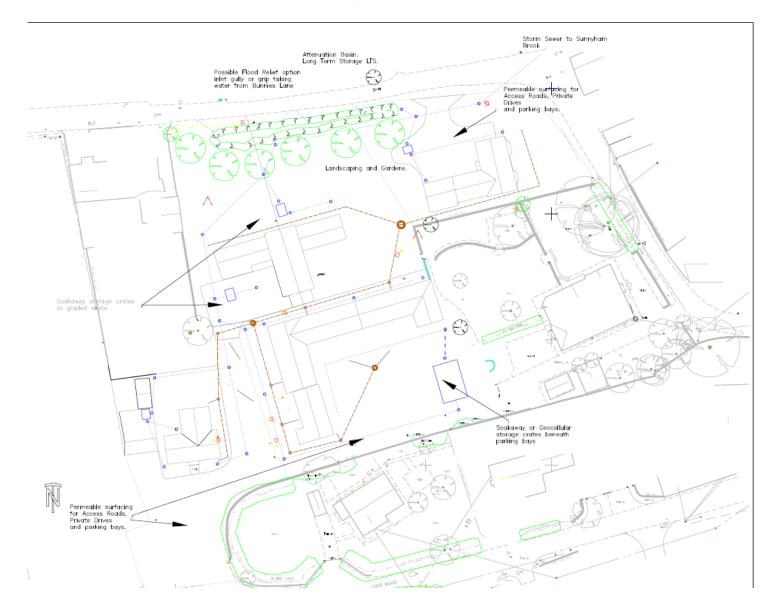
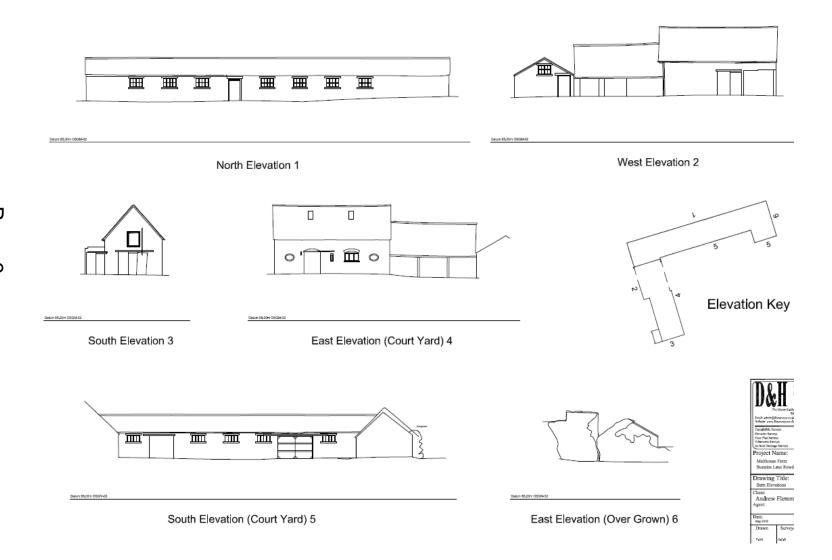


Figure 2.3: Environment Agency Published Surface Water Flood Map

Drainage Strategy



Existing Elevations of Barns to be converted

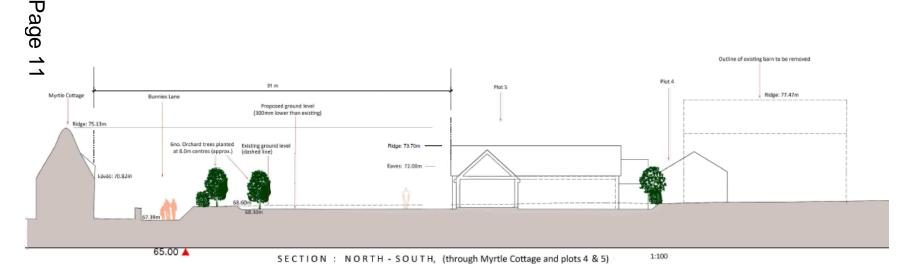


Proposed Elevations of Barns to be converted



Proposed Cross Sections





Site Photos into the site









Photos within the site









Photos within the site



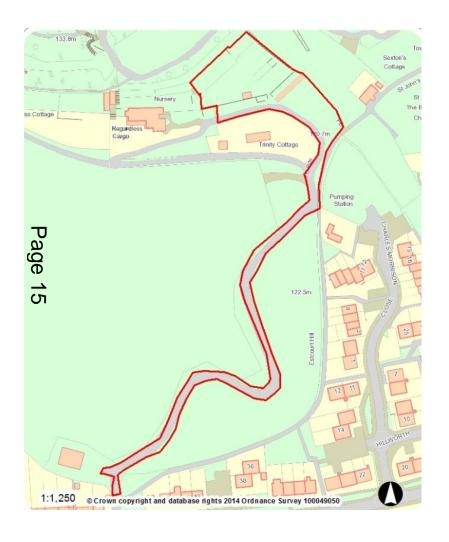


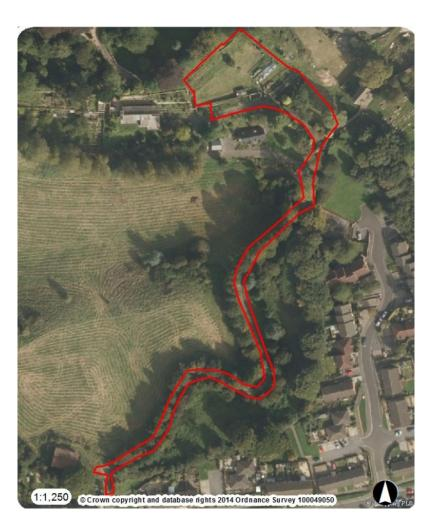


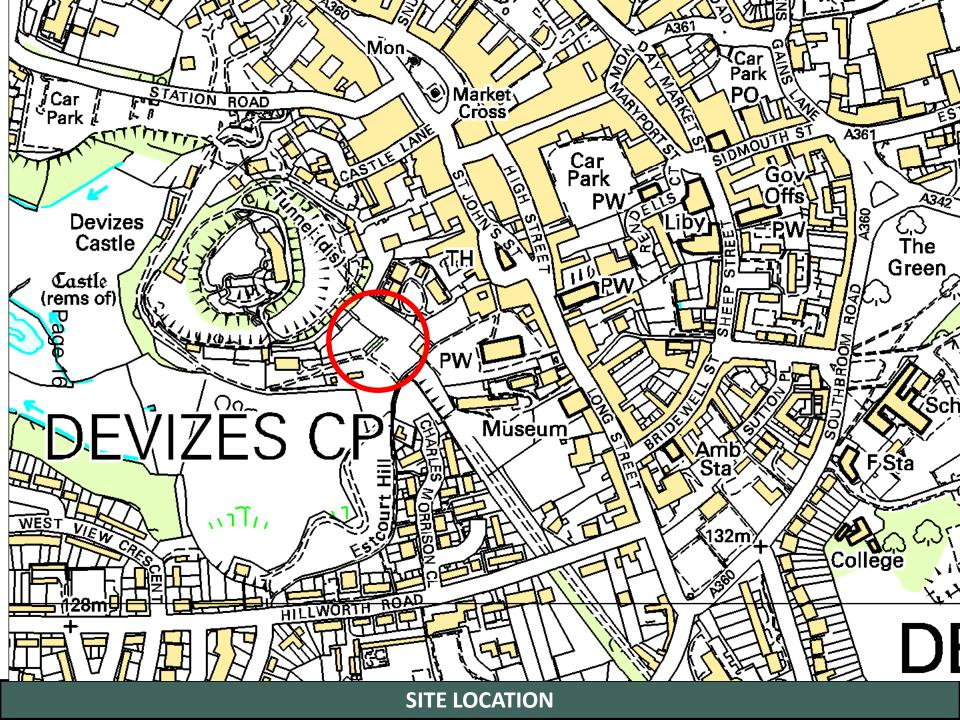


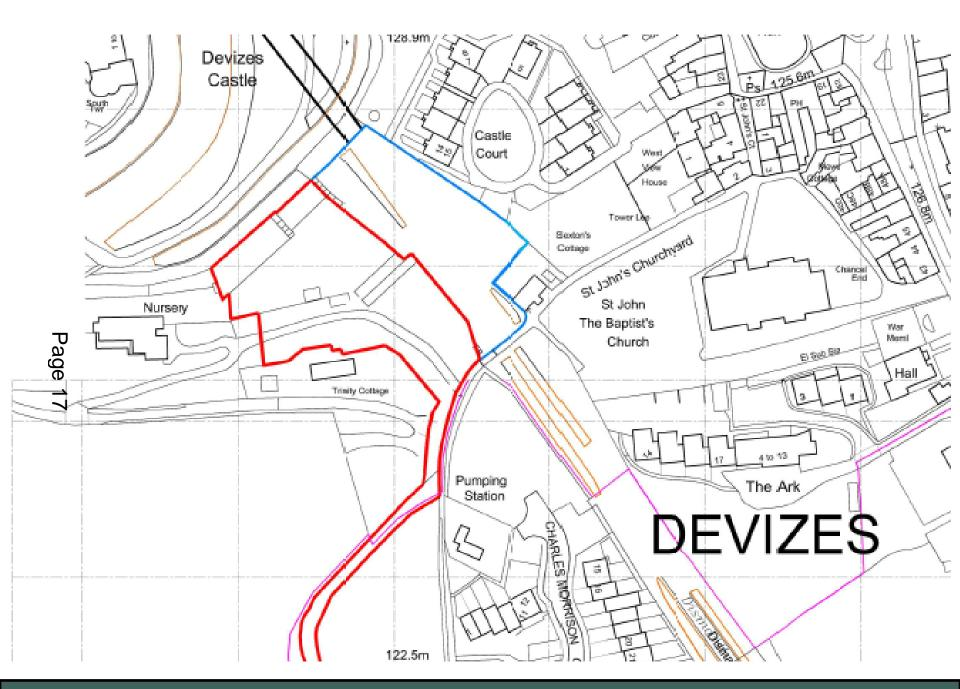
7b) 18/07000/FUL Land to the rear of Trinity Cottage, Castle Grounds, Snails Lane, Devizes, SN10 1DB Proposed dwelling on site of former horticultural buildings.

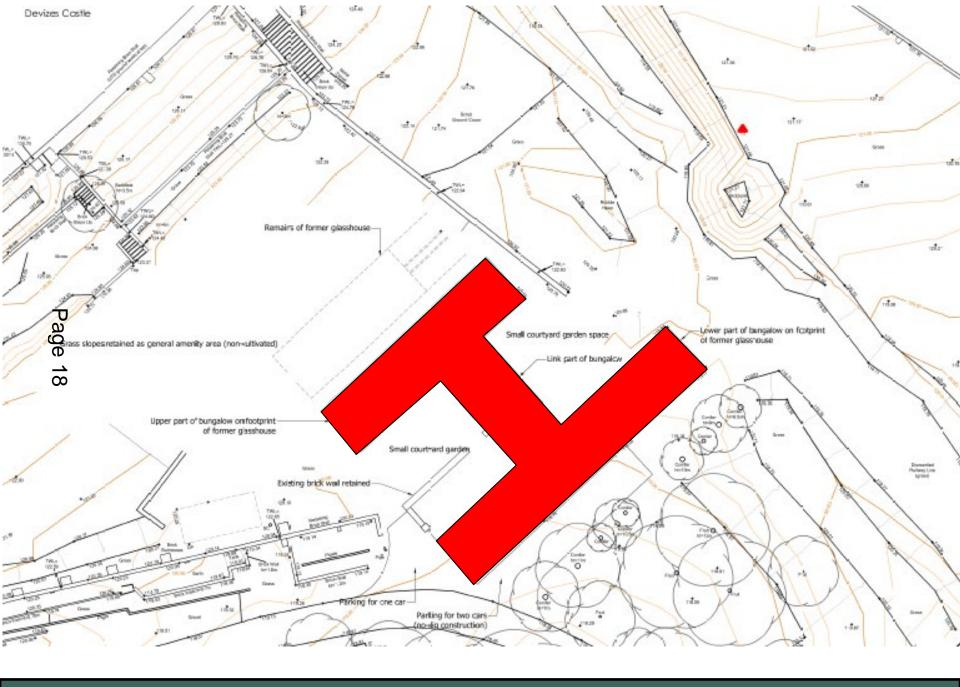
Recommendation: REFUSAL

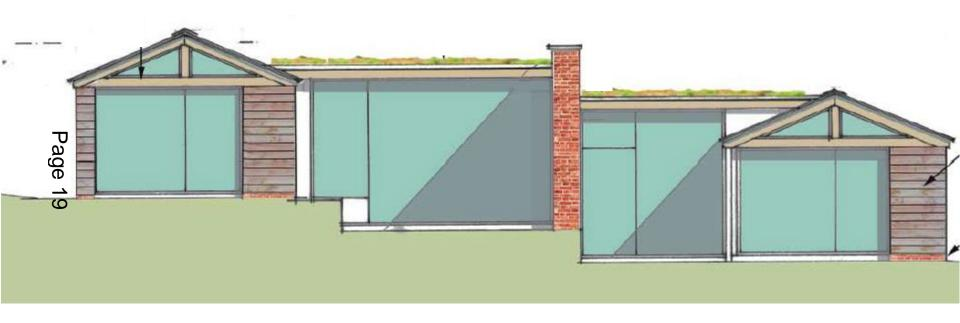












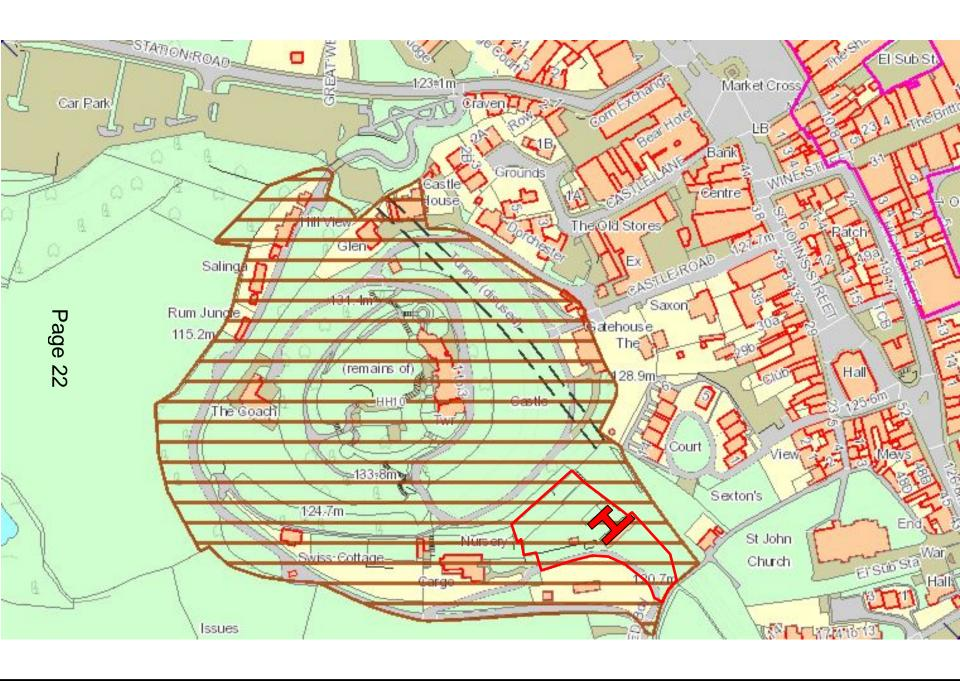


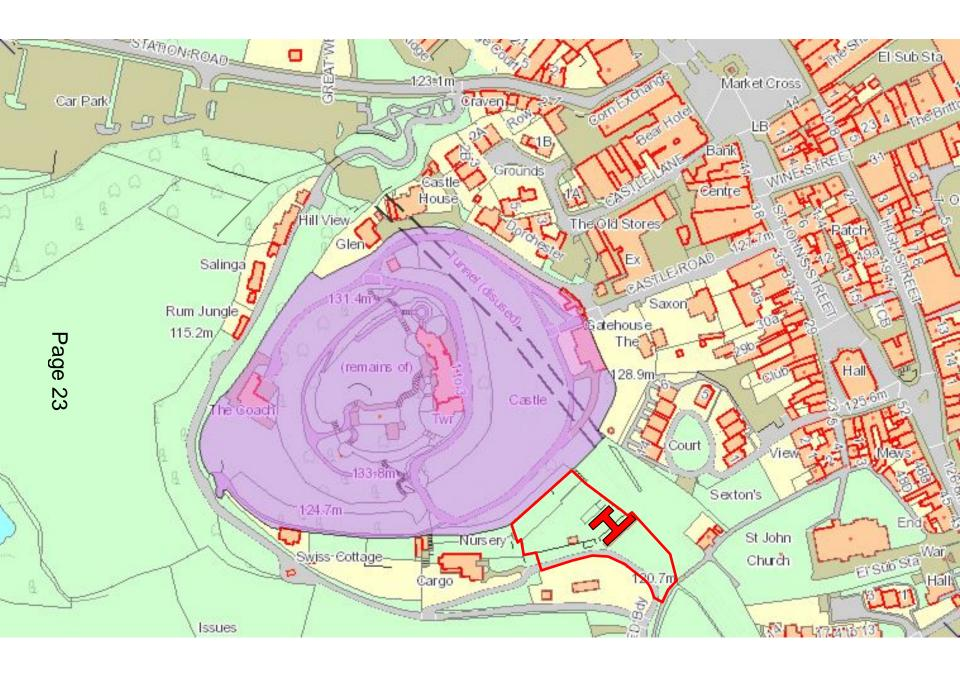


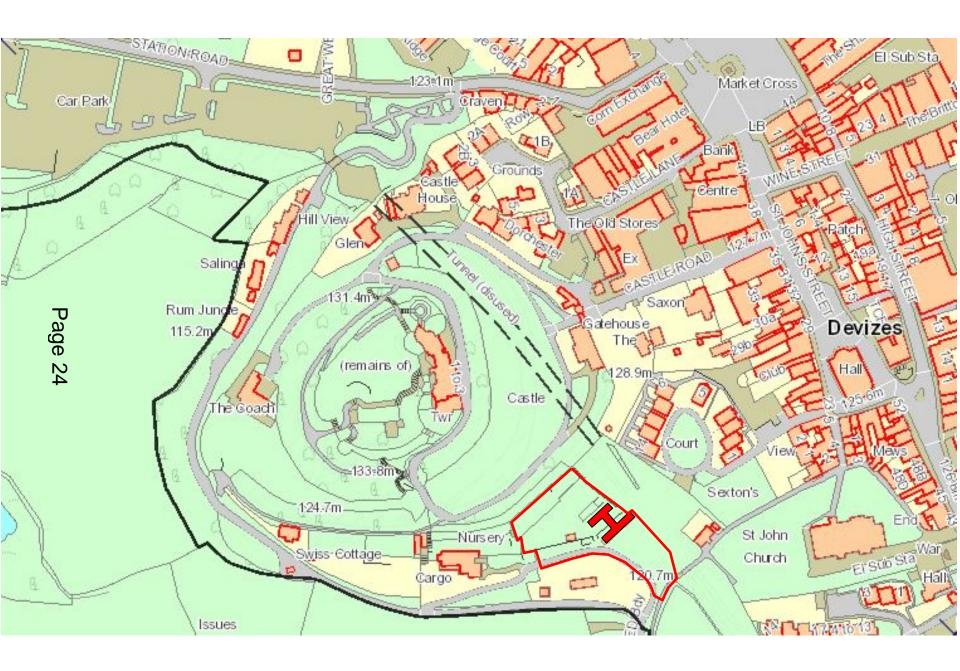
NORTH EAST ELEVATION

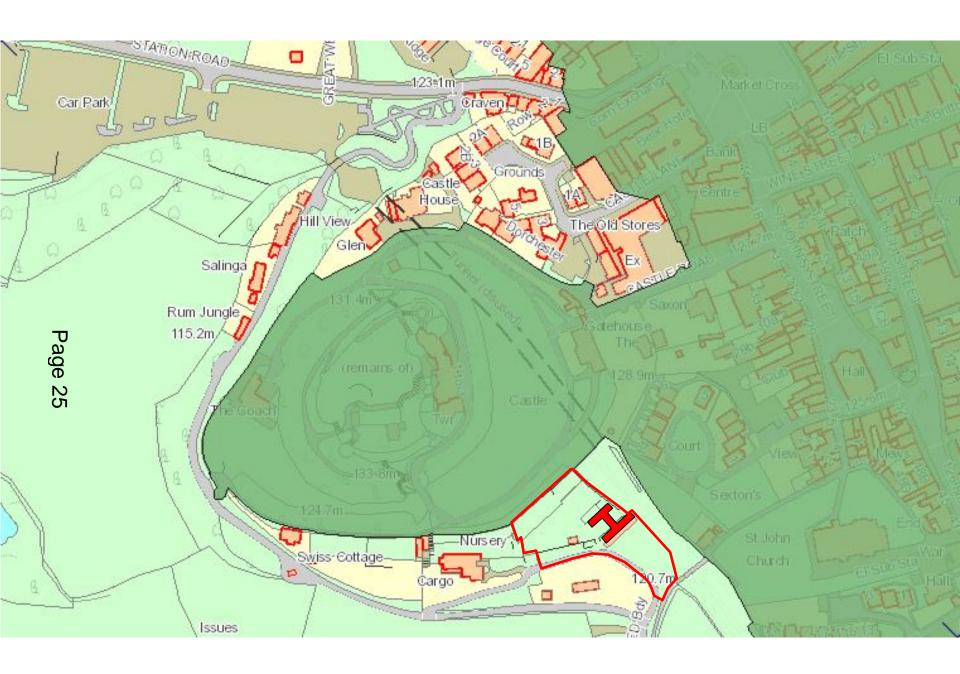


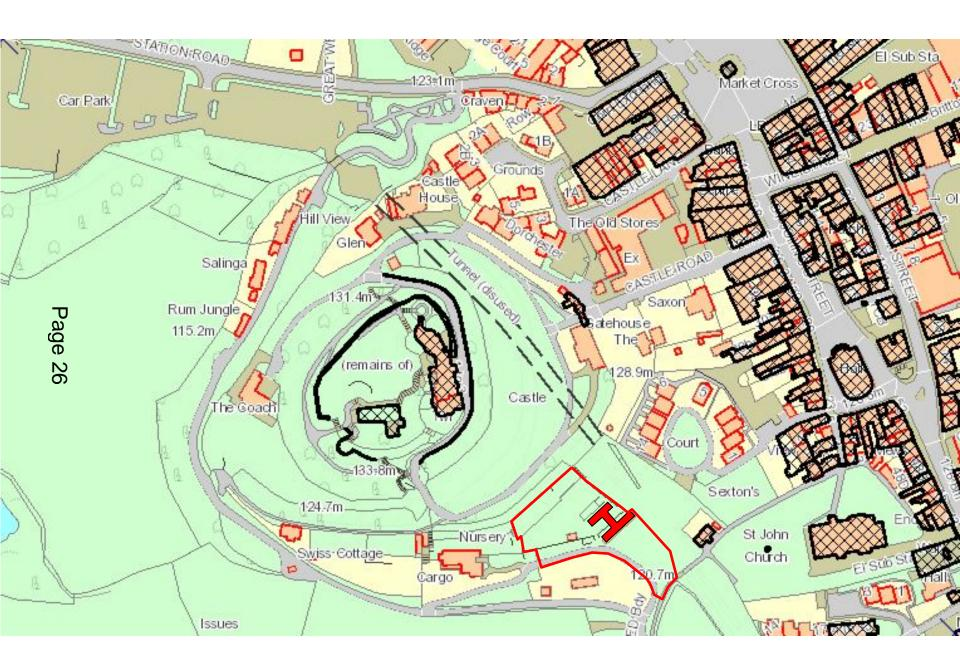
NORTH WEST ELEVATION





















AREA OF MINIMUM CHANGE





VIEW TOWARDS CASTLE WALLS WITH GLASSHOUSES TO THE LEFT



Town and Country Planning Act 1990 Wildlife and Countryside Act 1981

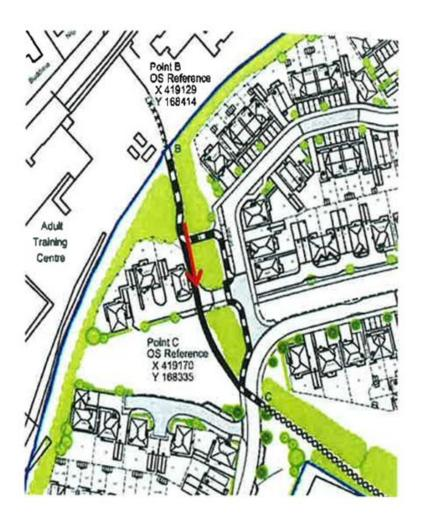
THE WILTSHIRE COUNCIL MARLBOROUGH 30
DIVERSION AND DEFINITIVE MAP AND
STATEMENT MODIFICATION ORDER 2018

Location Plan – Modification









Wiltshire Council









Representations and Objections

 6 current objections to the making of the order from local residents.

Marlborough Town Council withdrew their objection.

 The Ramblers local representative has confirmed they do not object to the order.

Key Points

 Planning permission has been approved by Wiltshire Council which will obstruct public footpath MARL30 with visitor parking bays and a private driveway.

 The only legal test to divert the footpath under s.257 of The Town and Country Planning Act 1990 is that is necessary to divert the path to enable development to take place in accordance with planning permission.



Eastern Area Planning Committee

1st November 2018